Marcus Garvey Park Street Area Improvements

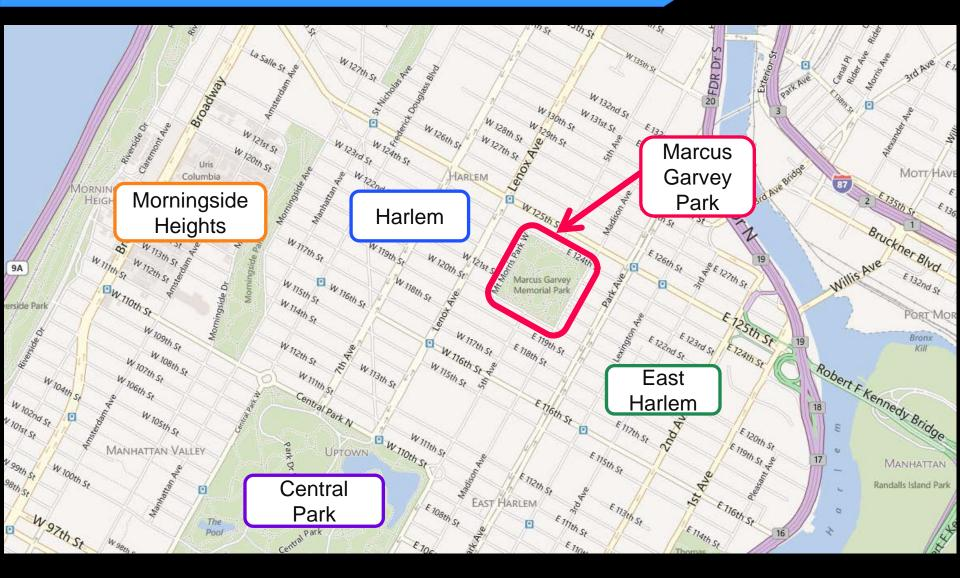
ONE WAY

Spring 2013

Commissioner Janette Sadik-Khan, New York City Department of Transportation Presented by Pedestrian Projects Group, January 8 & 9, 2013 to Community Boards 11 & 10



Local Neighborhoods



Community Board Districts



Focus Area

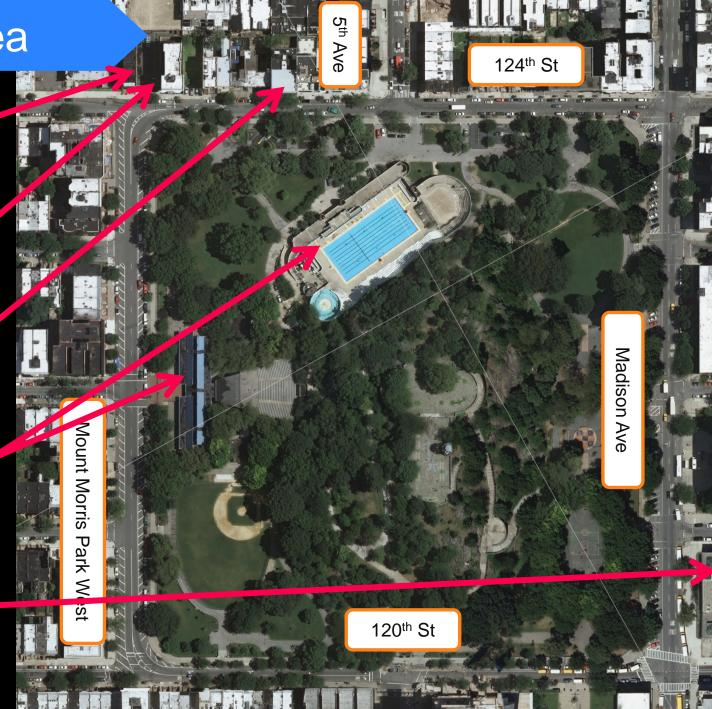
Senior Center

Harlem Village Academy

Library

Marcus Garvey Park, Pool & Rec Center

> P.S. 79 Horan School



Existing

Mount Morris Park West

General Issues

Community Request

- Mount Morris Park Community Improvement Association requested safety improvements
- Community letters and e-mails requesting safety improvements

Safety Issues

- Crashes on W 120th St due to turns from MMPW
- Wide roads induce speeding and unpredictable driver behavior
- Long or unmarked crosswalks

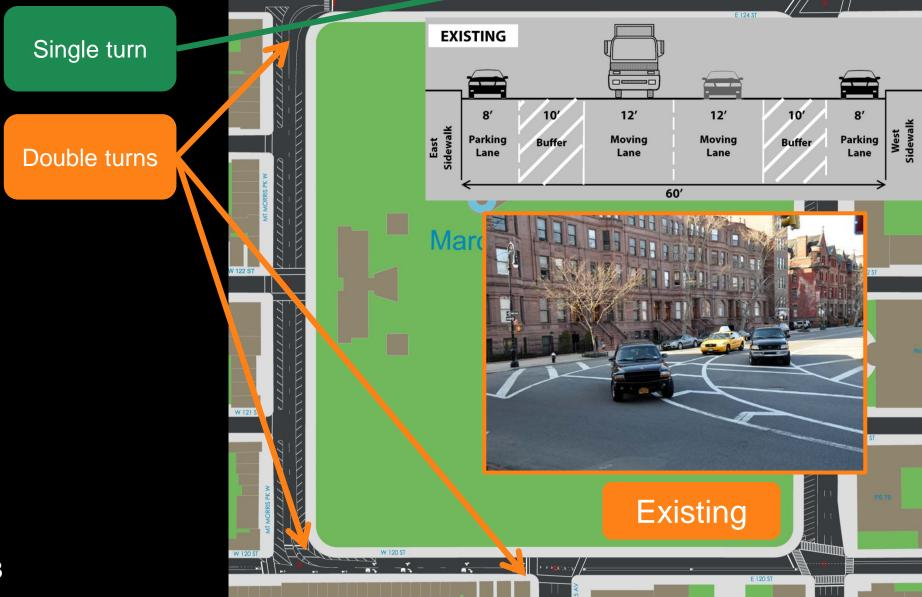


Wide Road & Crashes

Overly wide and underutilized road allows speeding and weaving



Double Turns



W 124 ST

Long or Unmarked Crosswalks



Rapid Response Toolkit

- Pavement markings
- New signage



- Painted and/or textured surfaces
- Flexible delineators
- Granite blocks and/or planters





Rapid Response Toolkit

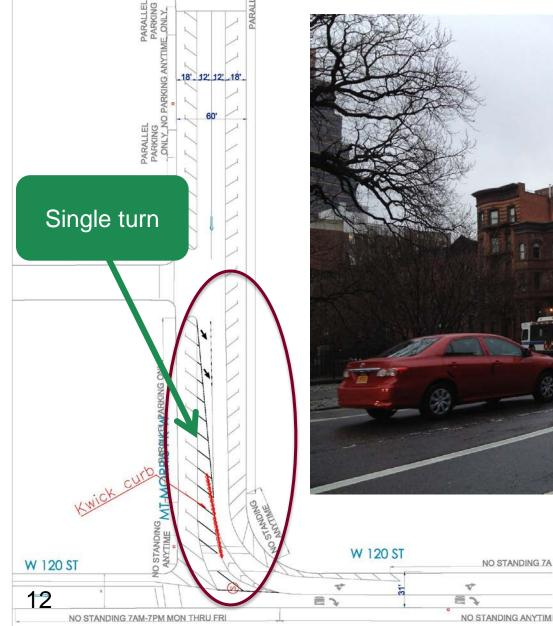




Sidewalk extensions with and without maintenance partners



Interim Solution





New crosswalks



•

E 122 ST

E 121 ST

mminnin

T

E 120 ST

E 124 ST

W 124 ST

+ 2

W 123

W 122 ST


W 121 ST

W 120 ST

Organize MMPW to one lane & eliminate double turns



New painted sidewalk extensions



861-6787

Ma

0

Shorten crosswalks with painted sidewalk extensions

Tighten turning angle at MMPW & W 120th St




Safety Improvements:

- Add new crosswalks
- Eliminate double turns and reduce Mt Morris Park West to one lane
- Create new sidewalk extension space along Marcus Garvey Park
- Add painted sidewalk extensions at all intersections around the Park





nyc.gov/dot



Thank You